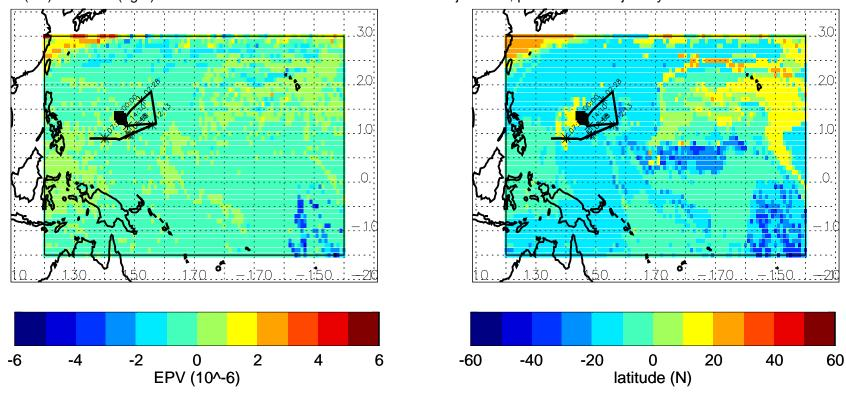
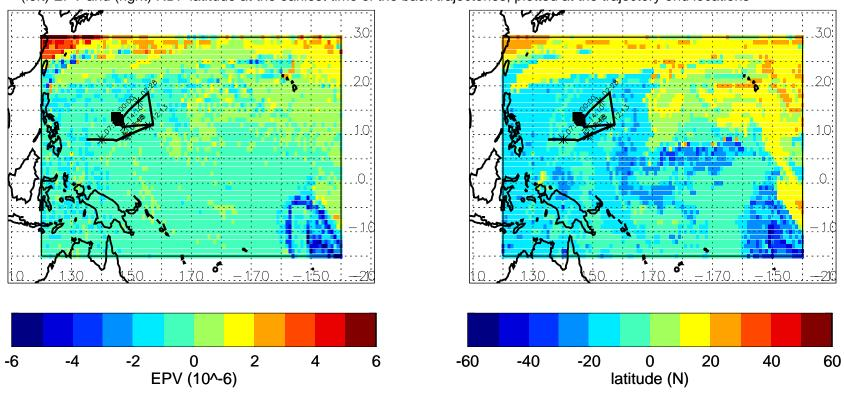
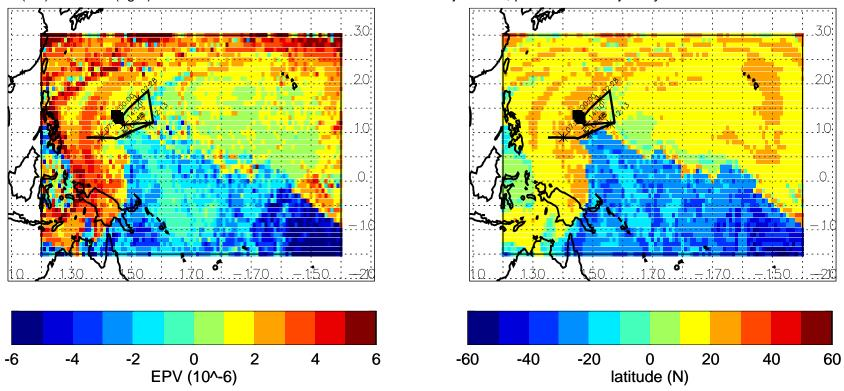
EPV and latitude of origin of the 10-day back trajectories at 43 kft level on 02/26/2014, 00Z (left) EPV and (right) RDF latitude at the earliest time of the back trajectories, plotted at the trajectory end locations



EPV and latitude of origin of the 10-day back trajectories at 48 kft level on 02/26/2014, 00Z (left) EPV and (right) RDF latitude at the earliest time of the back trajectories, plotted at the trajectory end locations



EPV and latitude of origin of the 10-day back trajectories at 53 kft level on 02/26/2014, 00Z (left) EPV and (right) RDF latitude at the earliest time of the back trajectories, plotted at the trajectory end locations



EPV and latitude of origin of the 10-day back trajectories at 58 kft level on 02/26/2014, 00Z (left) EPV and (right) RDF latitude at the earliest time of the back trajectories, plotted at the trajectory end locations

