

20

0

40

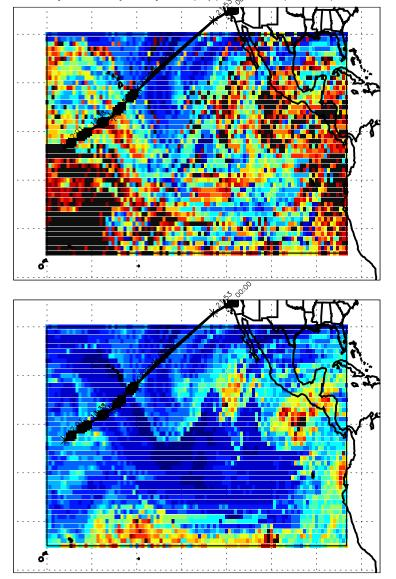
RH (%)

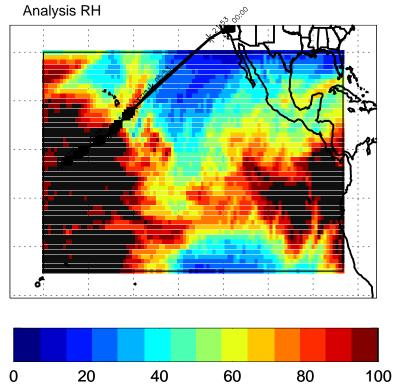
## Relative humidity at 47 kft level on 02/28/2013, 00Z

80

100

14-day back trajectory RH (top) w/ conv, (bottom) w/o conv





20

0

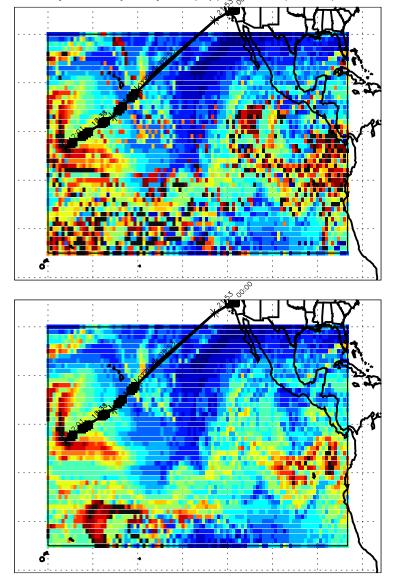
40

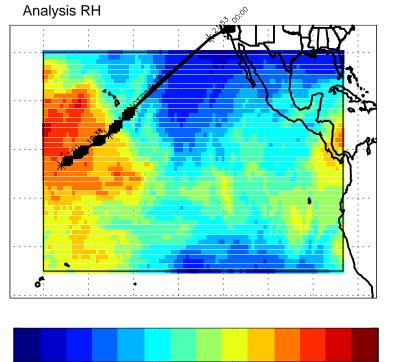
RH (%)

## Relative humidity at 53 kft level on 02/28/2013, 00Z

80

14-day back trajectory RH (top) w/ conv, (bottom) w/o conv





60

RH (%)

40

20

0

100

80

## Relative humidity at 57 kft level on 02/28/2013, 00Z

14-day back trajectory RH (top) w/ conv, (bottom) w/o conv

